MOJOSONGO ATLAS

ASSETS

What's happening in Mojosongo?

Mojosongo is a very large Kelurahan in north Solo. Most of the residents are newcomers and many resettled here from flood prone areas of the city. A national government housing project provided new infrastructure for expansion.

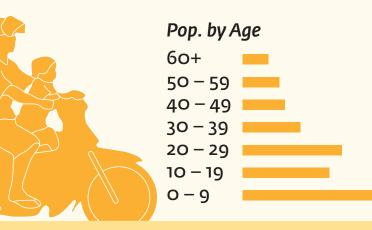


Mojosongo's Location in Solo

This Mini Atlas collects information about Mojosongo so everyone can see and understand what is going on. Information

MOJOSONGO PROFILE

Population = 45,080 # Households (HH) = 11,145 Average HH size = 4.0



about the condition of services can help people discuss what they want from the annual participatory budgeting process, musrenbang. Our goal is to make citizens more informed about their communities.

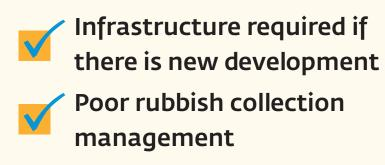
What are Kelurahan assets?

Available land for new development



Employment opportunities in factories and market

What are potential issues?



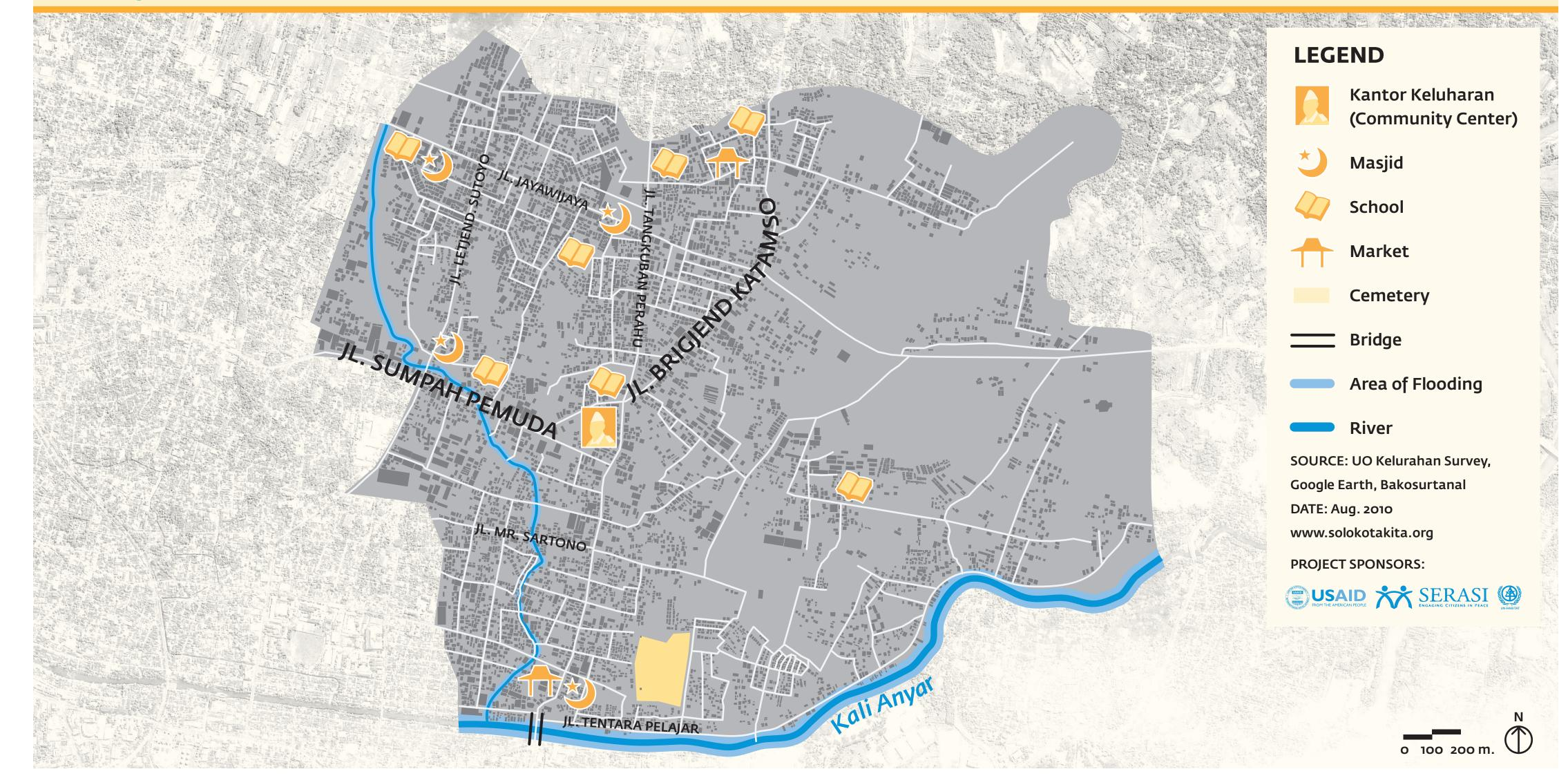
Need for resettlement services for newcomers

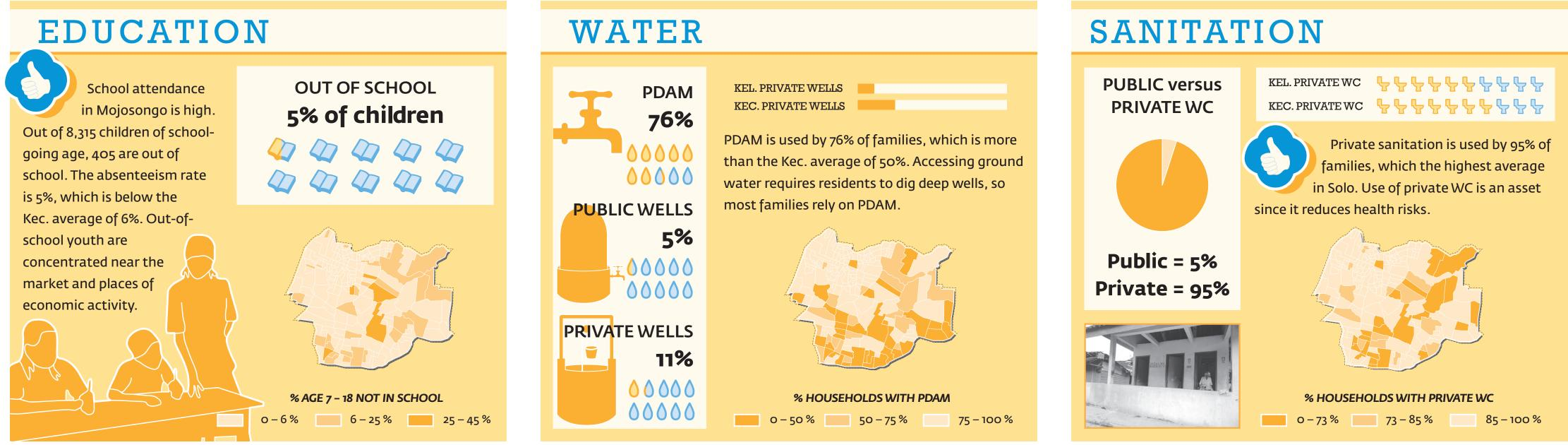


Working at a Tofu Factory in Mojosongo

New housing opportunities have allowed families to relocate from other at-risk areas of the city. These families will have special needs such as finding jobs in order to successfully transition to their new communities.

MOJOSONGO NEIGHBORHOOD MAP



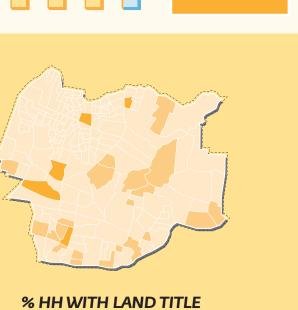


HOUSING



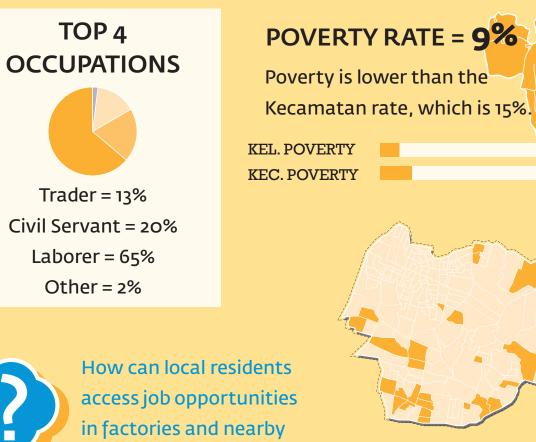


LAND TITLES = 92%



0 - 50 % 50 - 77 % 77 - 100 %

ECONOMY / POVERTY



HEALTH



What health risks are residents concerned about?

Common health problems may be related to the condition of air and water. Poor drainage leads to mosquito-borne disease. Factory pollution lowers air quality, which increases ISPA.

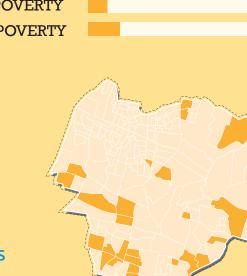


3 – Mosquito-borne illness such as dengue





development?



0 – 15 % 15+ %

% HOUSEHOLDS IN POVERTY

1 – Rubbish management 2 – Poor drainage