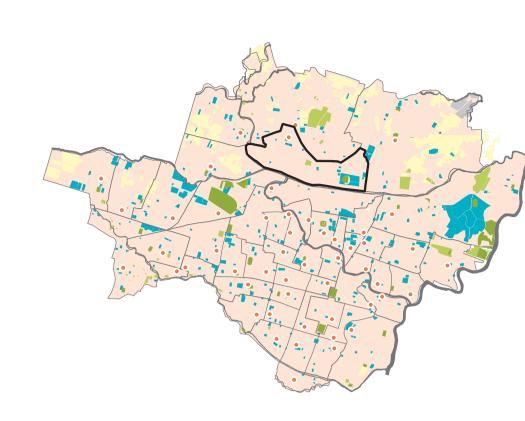
## Nusukan Atlas

## What is a Mini Atlas?

The Solo Kota Kita mini atlases collect information about neighborhoods so residents can understand the development of the city. Information about the condition of services can help people discuss what to prioritize in the annual participatory budgeting process, known as *musrenbang*.

PUBLISHED BY YAYASAN KOTA KITA IN MAY 2013

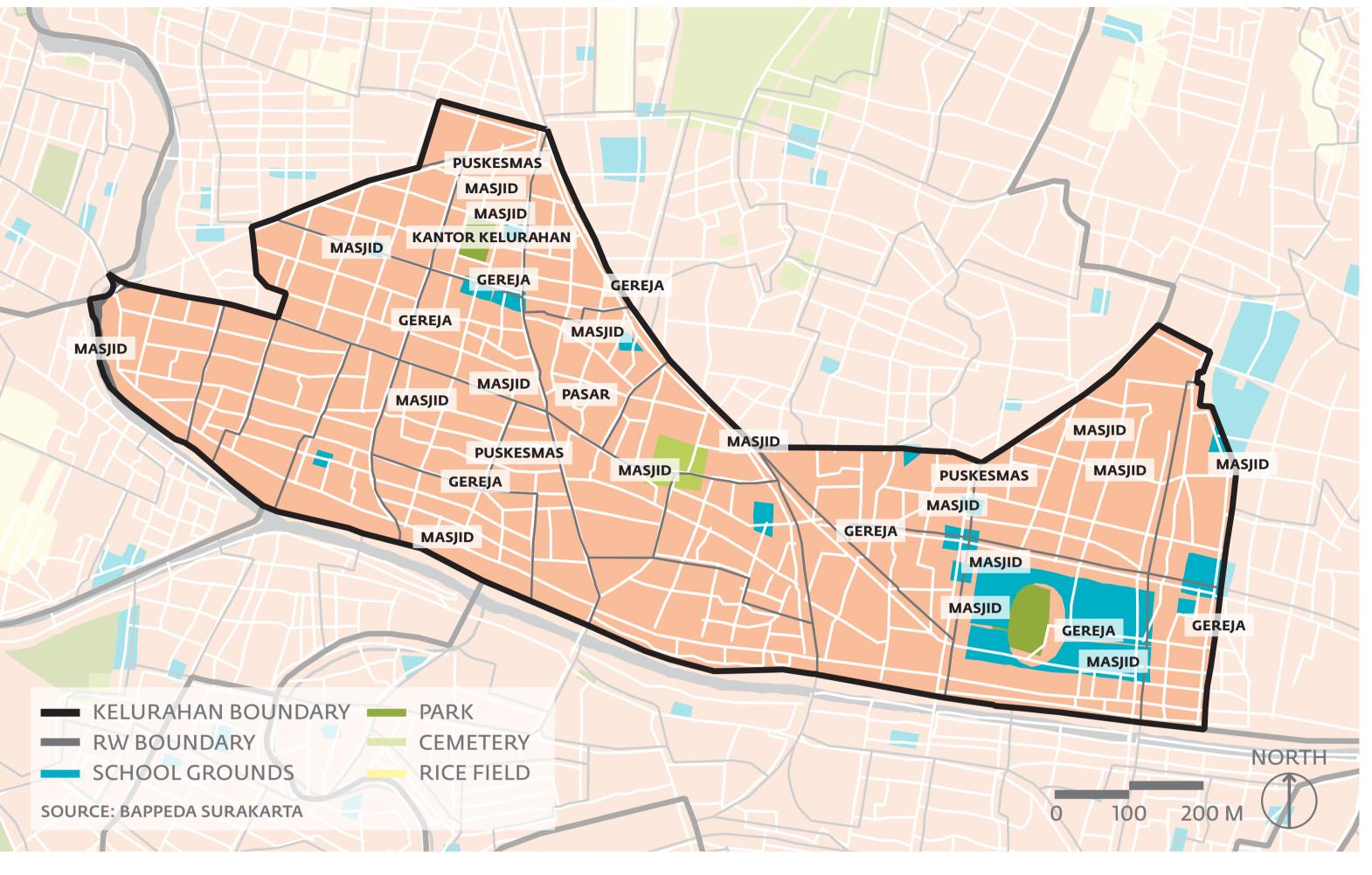
### **SOLO CITY MAP**



# Kelurahan Trends & Issues

- Kelurahan office is undergoing ronovation, service in conducted at temporary location
- Kalianyar riverbank is settlement sterile, inhabitants have been relocated
- Restoration of public facilities in some locations

## Neighborhood Map



## Kelurahan Facts

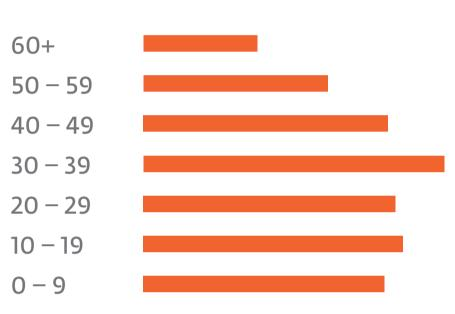
### KELURAHAN

Population = 27,164 # Households (HH) = 8,122 Average HH Size = 3.3

#### **KOTA SOLO**

Population = 500,074 # Households (HH) = 147,253 Average HH Size = 3.4

#### POPULATION BY AGE



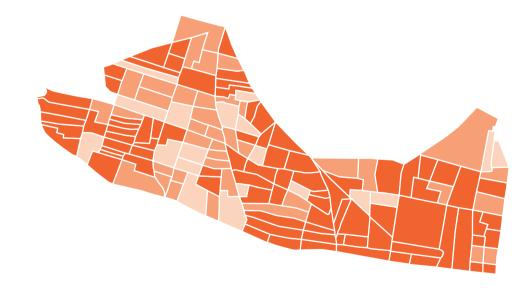
High proportions of young people and the elderly in neighborhoods is an indicator of social dependency and the need for education and health services.

## WATER

MUSKEL. THEME: INFRASTRUCTURE

#### % HH WITH PDAM

0-30% PDAM provides clean water for
 30-56% drinking and household use – but it is
 56-100% often lacking especially in poor areas.



KELURAHAN % PDAM

KOTA % PDAM

% HH with PDAM = **28%** 

## **SANITATION**

MUSKEL. THEME: INFRASTRUCTURE

#### % HH WITH PUBLIC TOILET

O − 16 % Public toilets are important for
 16 − 40 % maintaining public health in areas where
 40 − 70 % people lack sanitation at home.



KELURAHAN % PUBLIC | % PRIVATE | NO DATA

KOTA % PUBLIC | % PRIVATE | NO DATA

% HH with Public Toilet = **7%** | % HH with Private

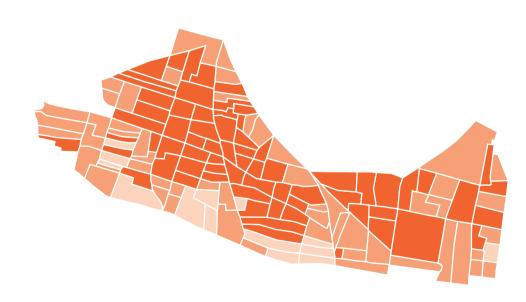
Toilet = **68%** | % No Data = **25%** 

## **POVERTY**

MUSKEL. THEME: ECONOMY | GOV'T AFFAIRS

#### % HH IN POVERTY

O - 24 % There is poverty in almost every
24 - 45 % neighborhood in Solo, but in some areas
45 - 87 % the rate is disproportionately high.



KELURAHAN % HH IN POVERTY

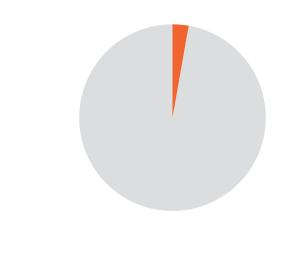
KOTA % HH IN POVERTY

% HH in Poverty = **28%** 

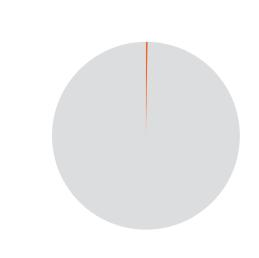
## **VULNERABILITY**

MUSKEL. THEME: SOCIETY / CULTURE | GOV'T

#### % YOUTH NOT IN SCHOOL



% PEOPLE DISABLED



Vulnerability can be measured in many ways – people without access to education or with a disability face specific life challenges that need to be paid attention to.

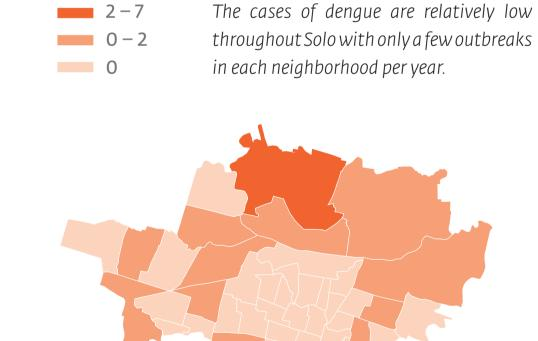
Total Youth Age 7 – 18 = **4,950** |

Total People who are Disabled = **148** 

## HEALTH

MUSKEL. THEME: SOCIETY / CULTURE | GOV'T

#### # OF DENGUE CASES



Maintaining public health with respect to dengue is related to providing sanitation and drainage infrastructure and keeping the public realm clean.

Total Dengue Cases = **100** 

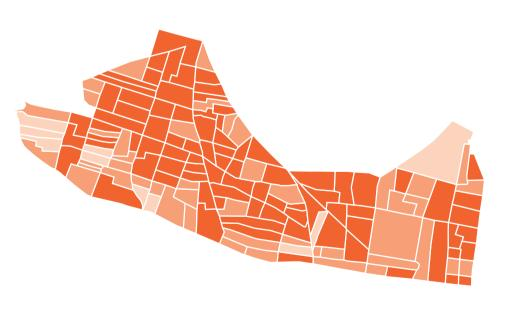
## HOUSING

MUSKEL. THEME: INFRASTRUCTURE

#### % HOUSES RTLH



Residents who have inadequate shelter typically are also exposed to other vulnerabilities related to income.



KELURAHAN % HOUSES RTLH



Total Houses = **5,646** | Total Houses RTLH = **506**